

FOR LEASE | RETAIL SPACE 2,181 SF Retail space for lease in Coney Island!

1728 Mermaid Avenue, Brooklyn, NY 11224

1728 Mermaid Avenue, Brooklyn, NY 11224



Executive Summary



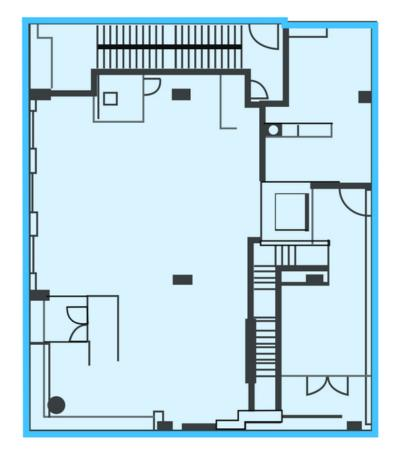
OFFERING SUMMARY		PROPERTY OVERVIEW
Available SF:	2,181 SF	2,181 SF Retail space for lease in Coney Island!
		LOCATION OVERVIEW
Lease Rate:	Upon Request	Located in Coney Island in close proximity to the Stillwell Ave transit stop.
Lot Size:	2,000 SF	Public transits: D, F, N & Q train at Stillwell Ave.
		Nearby local tenants: -Nathan's Famous
Year Built:	1930	-Dunkin' -McDonald's
Building Size:	6,560 SF	-Starbucks -IHOP -Citibank
Zoning:	R7A	-Santander Bank -Apple Bank -Sterling National Bank -Blink Fitness
Market:	Coney Island	-Stop & Shop -Key food Supermarkets

Broker is relying on Landlord or other Landlord-supplied sources for the accuracy of said information and has no knowledge of the accuracy of it. Broker makes no representation and/or warranty, expressed or implied, as to the accuracy of such information.

1728 Mermaid Avenue, Brooklyn, NY 11224



Additional Photos



1728 MERMAID AVE TOTAL AVAILABLE SPACE 2,181 SF

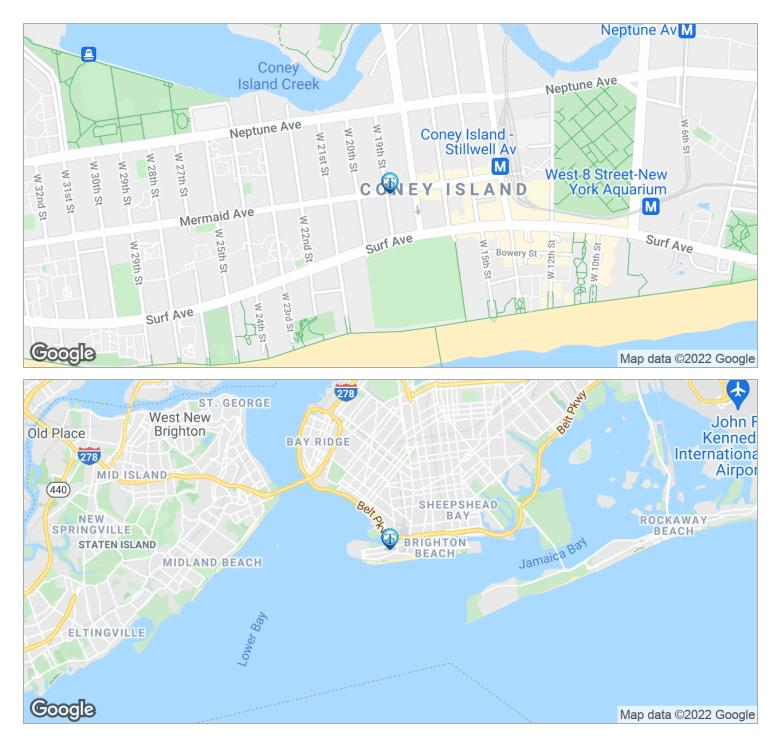
Broker is relying on Landlord or other Landlord-supplied sources for the accuracy of said information and has no knowledge of the accuracy of it. Broker makes no representation and/or warranty, expressed or implied, as to the accuracy of such information.





1728 Mermaid Avenue, Brooklyn, NY 11224

Location Maps



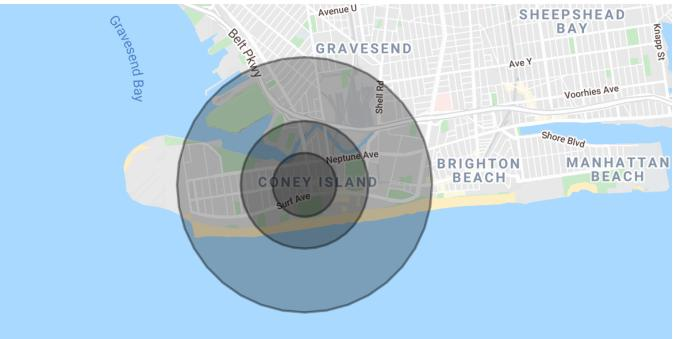
Broker is relying on Landlord or other Landlord-supplied sources for the accuracy of said information and has no knowledge of the accuracy of it. Broker makes no representation and/or warranty, expressed or implied, as to the accuracy of such information.



1728 Mermaid Avenue, Brooklyn, NY 11224



Demographics Map & Report



Google

Map data ©2022 Google

POPULATION	0.25 MILES	0.5 MILES	1 MILE
Total Population	6,022	14,969	45,829
Average Age	31.3	36.0	43.2
Average Age (Male)	27.2	32.9	40.0
Average Age (Female)	33.5	38.0	45.3
HOUSEHOLDS & INCOME	0.25 MILES	0.5 MILES	1 MILE
HOUSEHOLDS & INCOME Total Households	0.25 MILES 1,995	0.5 MILES 5,415	1 MILE 18,488
Total Households	1,995	5,415	18,488
Total Households # of Persons per HH	1,995 3.0	5,415 2.8	18,488 2.5

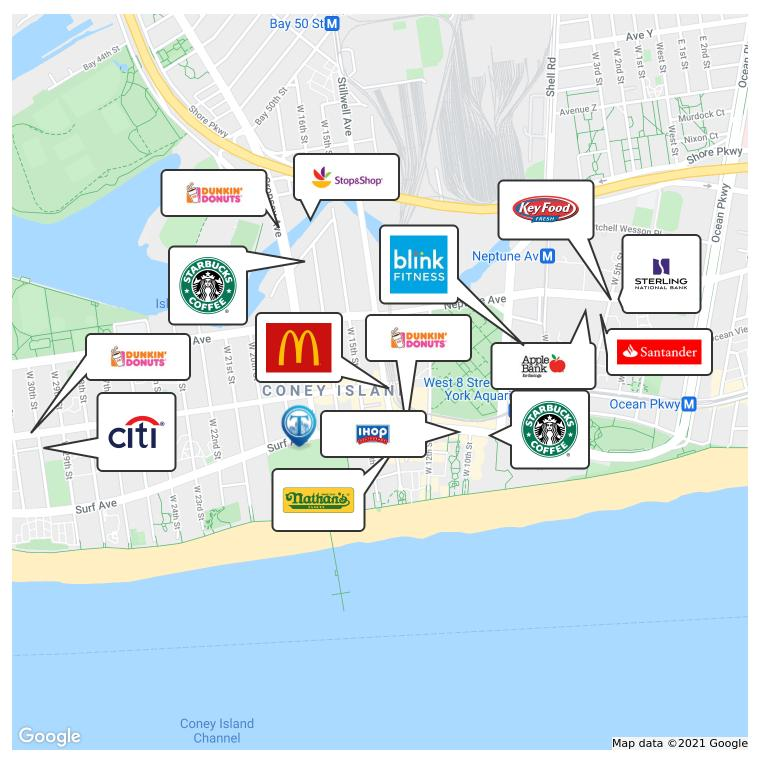
* Demographic data derived from 2010 US Census

Broker is relying on Landlord or other Landlord-supplied sources for the accuracy of said information and has no knowledge of the accuracy of it. Broker makes no representation and/or warranty, expressed or implied, as to the accuracy of such information.

1728 Mermaid Avenue, Brooklyn, NY 11224



Retailer Map



Broker is relying on Landlord or other Landlord-supplied sources for the accuracy of said information and has no knowledge of the accuracy of it. Broker makes no representation and/or warranty, expressed or implied, as to the accuracy of such information.

